

Upd: 2024-04-10 (version 0.17)

Pending:

- TS Approval
- Tel no to Remote Pilot

# Pilot Area Gothenburg

# **VHF** Channels

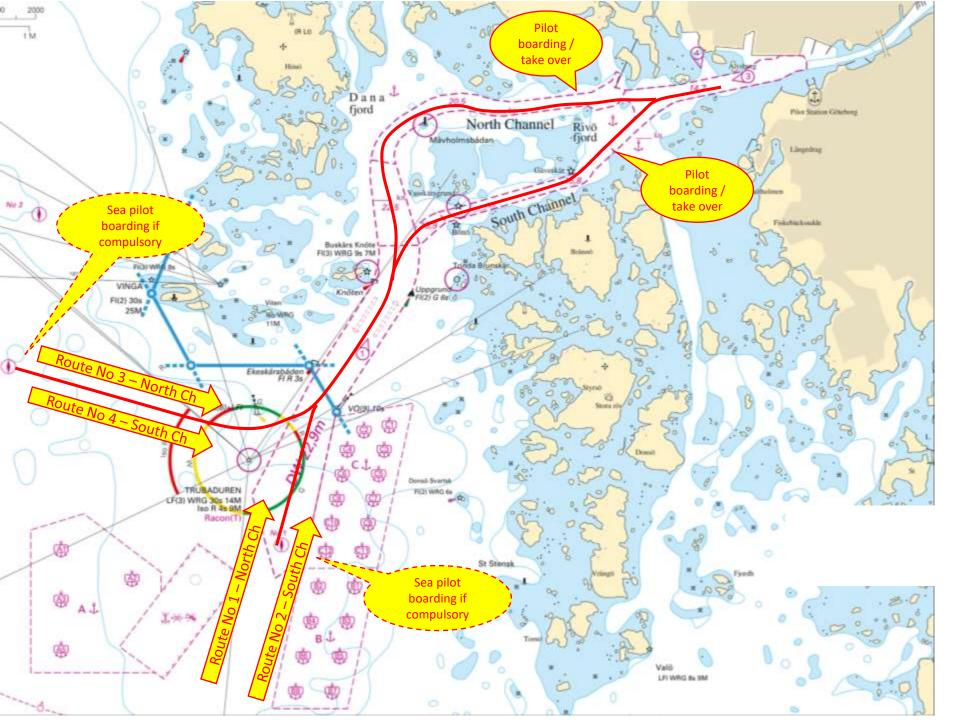
Remote Pilot on duty: Ch88 VTS Göteborg: Ch13 Göteborg Pilot: Ch11 Port Control + Skarvik Oil Harbour: Ch12 Torshamnen: Ch17 Tug operations: Ch08, Ch69, Ch15

# Phone numbers

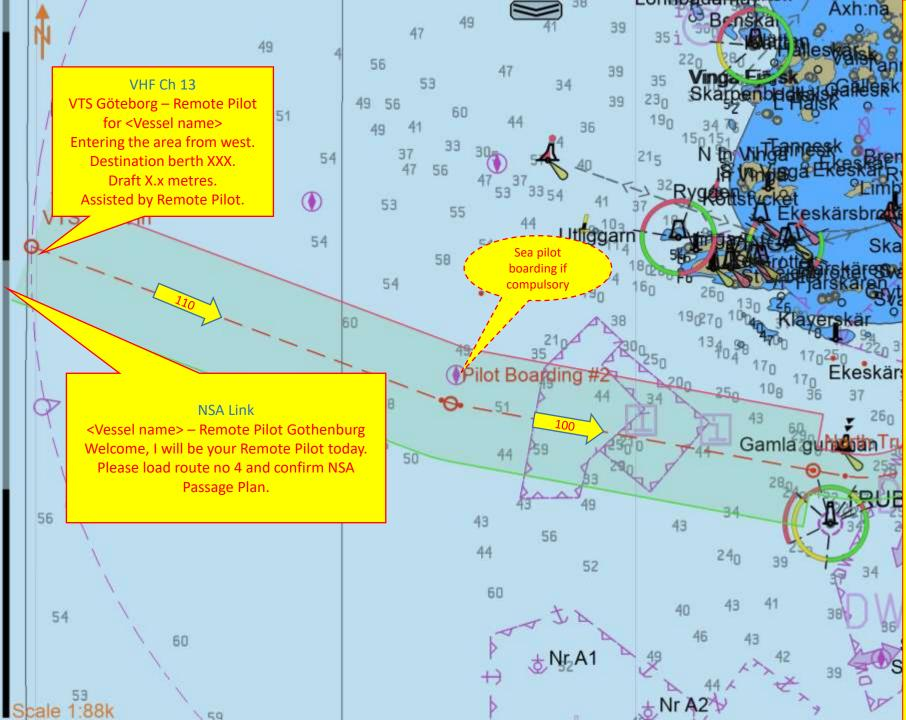
Remote Pilot on duty: +46-NNNNNNNNN Port Control: +46-31-368 75 15 Pilot: +46-771-63 06 70 Svitzer (tugs): +46-31-10 97 10 Klippan Boatmen (linesmen): +46-31-14 46 77

UKC in fairway: 0,7m / at berth: 0,5m

<u>www.sjofartsverket.se/gbg</u> (nautical information, official routes, geographical names, etc) <u>www.portgot.se</u> (local regulations, list of berths, tug regulations, weather forecast, etc)



# Inbound



#### INBOUND from West

15 min before entering the VTS area, connect with Remote Pilot.

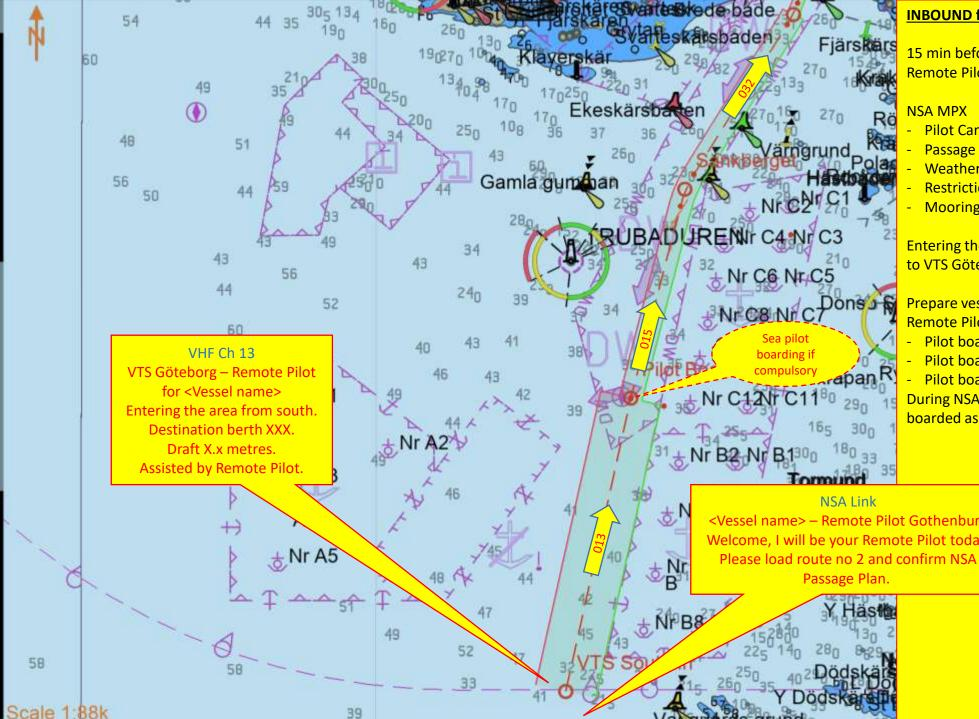
- NSA MPX
- Pilot Card
- Passage Plan route berth
- Weather
- Restrictions draft tug
- Mooring Plan, connections, side alongside

Entering the area: Remote Pilot will report your vessel to VTS Göteborg.

Prepare vessel to board Sea/Docking Pilot. Remote Pilot to confirm:

- Pilot boarding position and ETA
- Pilot boarding arrangement
- Pilot boarding speed and course

During NSA test period, compulsory Sea Pilot to be boarded as per regulations.



#### **INBOUND from South**

15 min before entering the VTS area, connect with Remote Pilot.

- **Pilot Card**
- Passage Plan route berth
- Weather
- Restrictions draft tug
- Mooring Plan, connections, side alongside

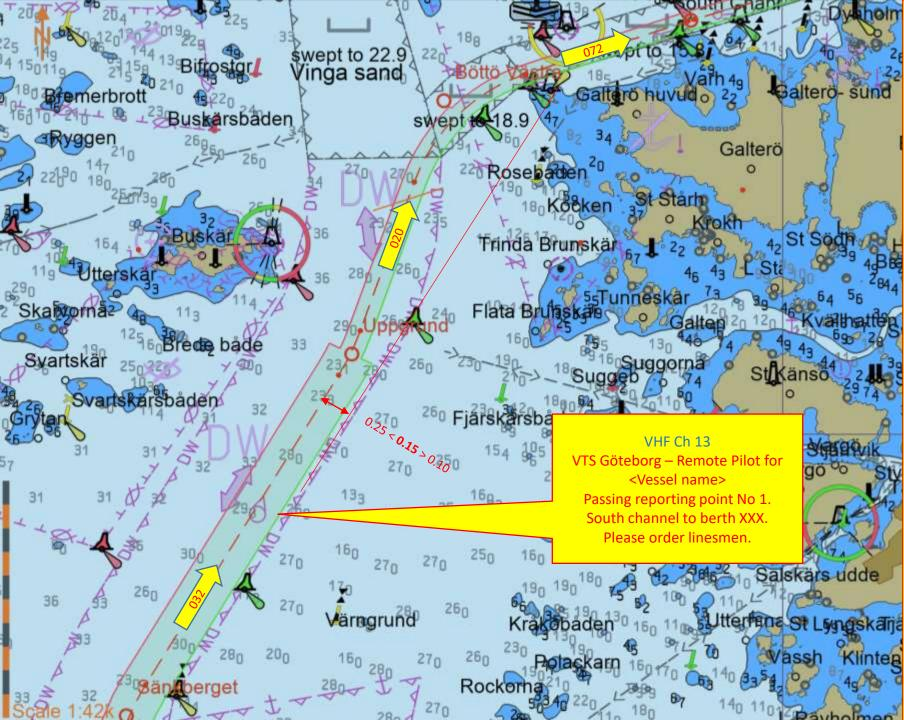
Entering the area: Remote Pilot will report your vessel to VTS Göteborg.

Prepare vessel to board Sea/Docking Pilot. Remote Pilot to confirm:

- Pilot boarding position and ETA
- Pilot boarding arrangement
- Pilot boarding speed and course

During NSA test period, compulsory Sea Pilot to be boarded as per regulations.

<Vessel name> – Remote Pilot Gothenburg Welcome, I will be your Remote Pilot today. Please load route no 2 and confirm NSA



#### INBOUND via South Channel

Courses: 032 - 020 - 072 - 074 - 047 - 078

Reporting point no 1: Remote Pilot will report your vessel to VTS Göteborg. Route / Destination / Linesmen

Depending of traffic situation: You or meeting vessels may change choice of route

No meetings of big vessels in the turns – adjust speed.

Check traffic from fairway N. Vinga.

Current may be significant over Vinga Sand up to Brandnäs.

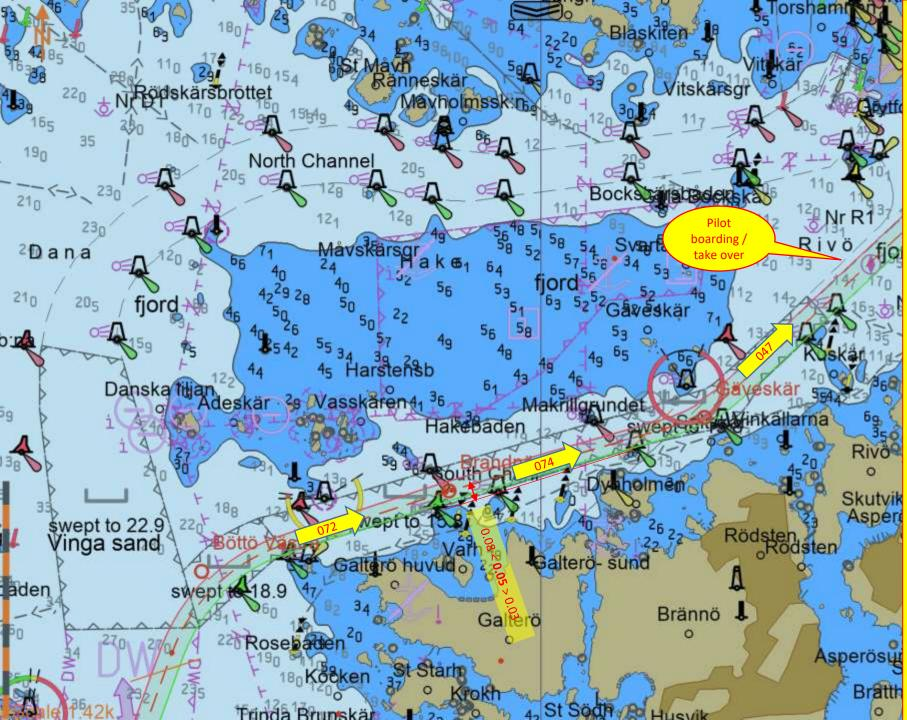
WOL: Böttö (EBL 071 over Galterö huvud) / (Trinda Brunskär = centre of turn R=0,8´)

WOL: Gäveskär (Torshamns pier over Gäveskär)

Leading line = Limitation line for deep draft vessels (not the centre of fairway). Leading line may be lit via VTS Göteborg.

Rivô: Slow speed (10 knots) if bunker operations and/or sensitive operations at Torshamnen

Anchor positions at Rivö South and North.



#### **INBOUND via South Channel**

#### Courses: 032 - 020 - 072 - 074 - 047 - 078

Reporting point no 1: Route / Destination / Linesmen

Depending of traffic situation: You or meeting vessels may change choice of route

No meetings of big vessels in the turns – adjust speed.

Check traffic from fairway N. Vinga.

Current may be significant over Vinga Sand up to Brandnäs.

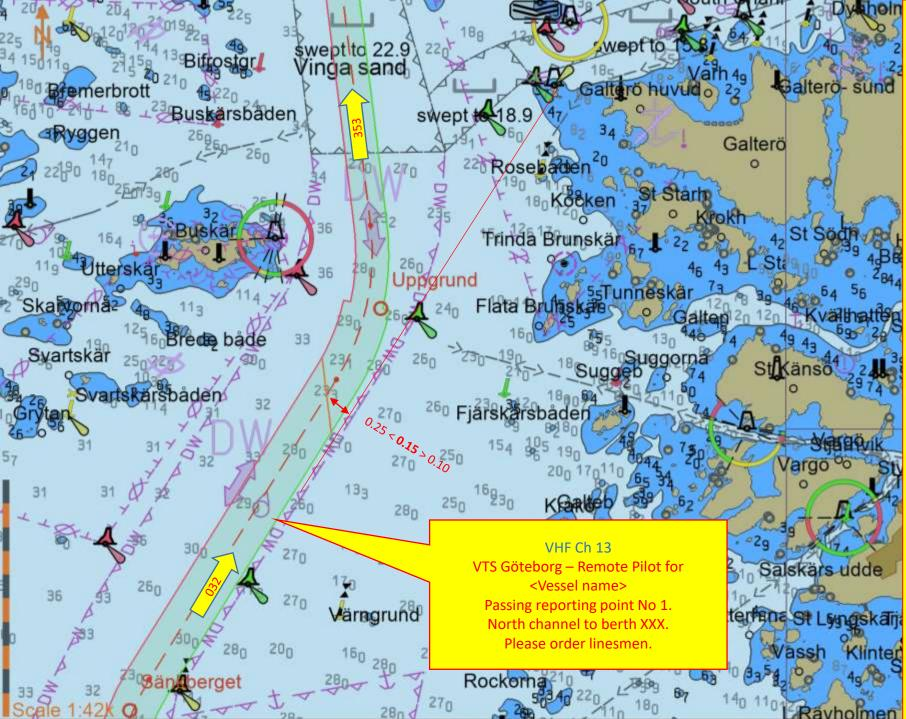
WOL: Böttö (EBL 071 over Galterö huvud) / (Trinda Brunskär = centre of turn R=0,8´)

WOL: Gäveskär (Torshamns pier over Gäveskär)

Leading line = Limitation line for deep draft vessels (not the centre of fairway). Leading line may be lit via VTS Göteborg.

Rivö: Slow speed (10 knots) if bunker operations and/or sensitive operations at Torshamnen

Anchor positions at Rivö South and North



#### **INBOUND via North Channel**

Courses: 032 - 353 - 060 - 100 - 083

Reporting point no 1: Remote Pilot will report your vessel to VTS Göteborg. Route / Destination / Linesmen

Depending of traffic situation: You or meeting vessels may change choice of route

No meetings of big vessels in the turns – adjust speed.

Outbound vessels in South Channel = right of way. Adjust speed. If meeting SB/SB – Radio contact ship to ship (Ch13) + no following vessels.

Check traffic from fairway N. Vinga.

WOL: Knöten (EBL 355 over Knöten or later depending on meeting vessels)

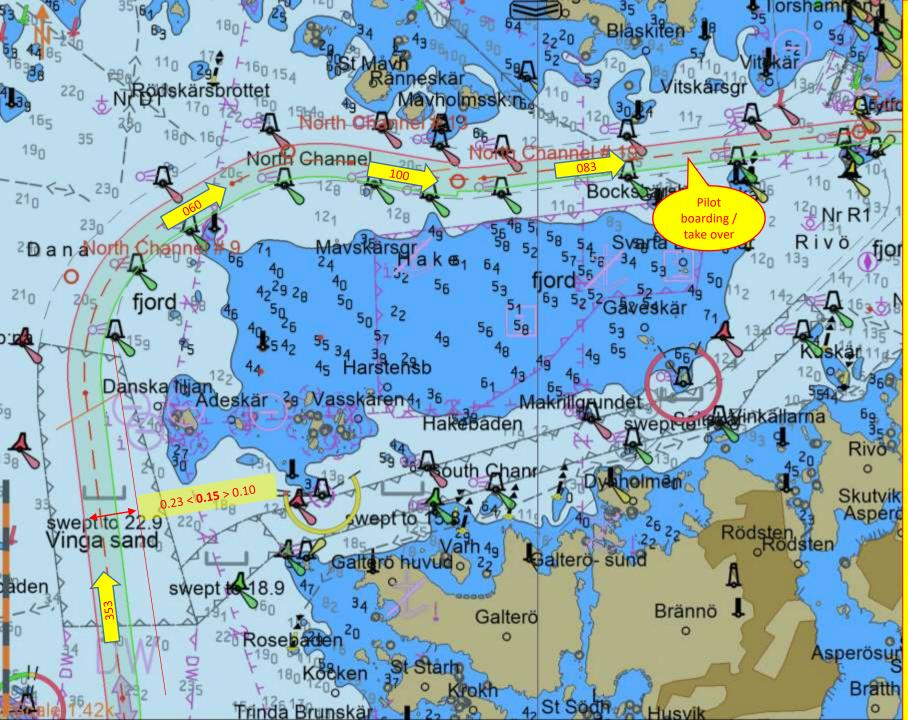
WOL: Danska liljan (EBL 060 over Måvholmsskären) / (Vasskären North = centre of turn R=1,0') / Mid turn check: Course 027 when EBL 060 passing Måvholmsbådan Racon.

Anchor position at Dana (Rossbåden 270/0,35')

Current may be significant between Måvholmsbådan and Torshamnen.

WOL: Måvholmsbådan (EBL 100 over No13).

Torshamnen: Slow speed (10 knots) if bunker operations Rivö and/or sensitive operations at Torshamnen. Page 8



#### INBOUND via North Channel

#### Courses: 032 – 353 – 060 – 100 – 083

Reporting point no 1: Route / Destination / Linesmen

Depending of traffic situation: You or meeting vessels may change choice of route

No meetings of big vessels in the turns – adjust speed.

Outbound vessels in South Channel = right of way. Adjust speed. If meeting SB/SB – Radio contact ship to ship (Ch13) + no following vessels.

Check traffic from fairway N. Vinga.

WOL: Knöten (EBL 355 over Knöten or later depending on meeting vessels)

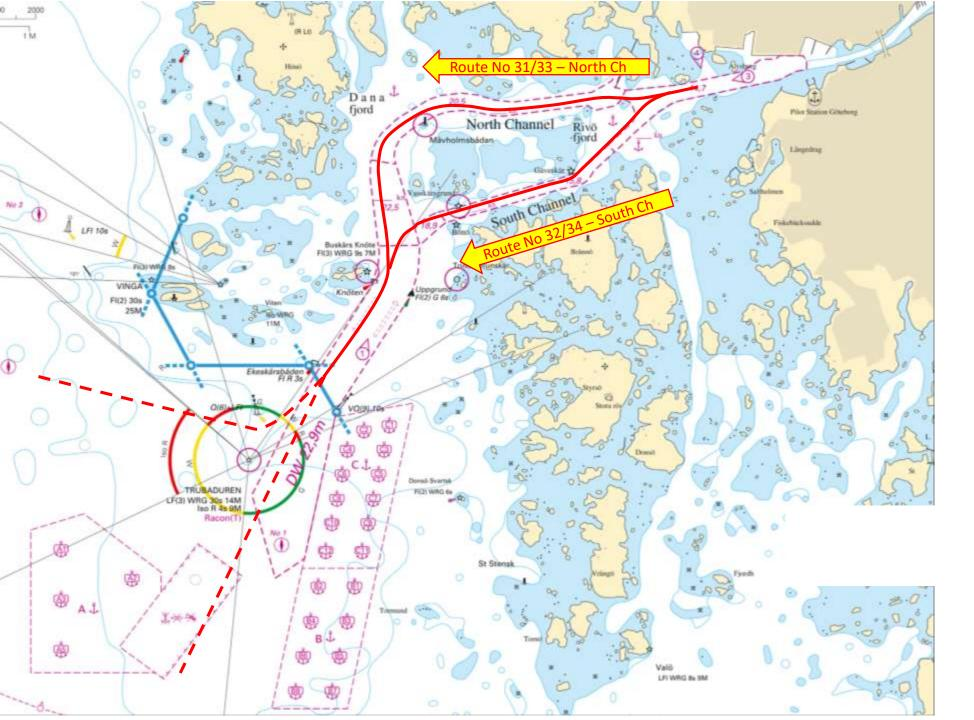
WOL: Danska liljan (EBL 060 over Måvholmsskären) / (Vasskären North = centre of turn R=1,0') / Mid turn check: Course 027 when EBL 060 passing Måvholmsbådan Racon.

Anchor position at Dana (Rossbåden 270/0,35')

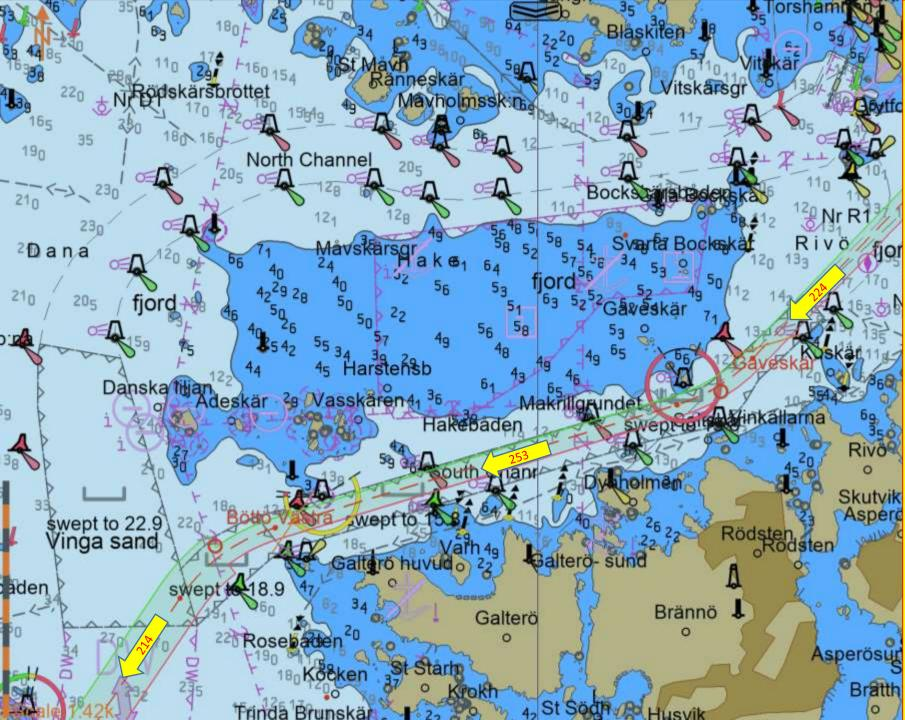
Current may be significant between Måvholmsbådan and Torshamnen.

WOL: Måvholmsbådan (EBL 100 over No13)

Torshamnen: Slow speed (10 knots) if bunker operations Rivö and/or sensitive operations at Torshamnen.



# Outbound



#### **OUTBOUND via South Channel**

Courses: 258 - 224 - 253 - 214

No meetings of big vessels in the turns – adjust speed.

Rivö: Slow speed (10 knots) if bunker operations and/or sensitive operations at Torshamnen

Anchor positions at Rivö South and North

Leading line = Limitation line for deep draft vessels (not the centre of fairway). Leading line may be lit via VTS Göteborg.

WOL: Gäveskär (EBL 253 over Gäveskär)

Knöten over Brandnäs = free of shallow water south Gäveskär.

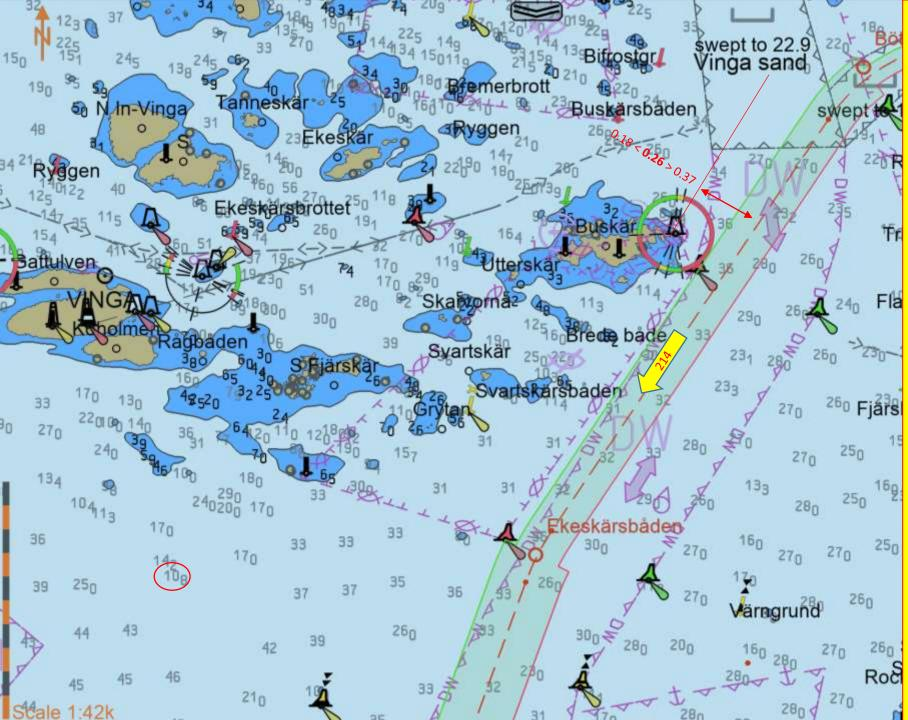
Current may be significant after Brandnäs out to Vinga Sand.

Outbound vessels from North Channel = Right of way. Check traffic from fairway N. Vinga.

WOL: Trubaduren over Böttö Västra (green buoy) in bearing 215 / (Trinda Brunskär = centre of turn R=0,9´)

Check traffic situation for a good plan out of traffic area. Option: Inform VTS Göteborg

If westbound after Ekeskärsbåden: Note shallow water (10m), keep 1M off Vinga land.



#### **OUTBOUND via South Channel**

#### Courses: 258 – 224 – 253 – 214

No meetings of big vessels in the turns – adjust speed.

Rivö: Slow speed (10 knots) if bunker operations and/or sensitive operations at Torshamnen

Anchor positions at Rivö South and North

Leading line = Limitation line for deep draft vessels (not the centre of fairway). Leading line may be lit via VTS Göteborg.

Fla WOL: Gäveskär (EBL 253 over Gäveskär)

Knöten over Brandnäs = free of shallow water south Gäveskär.

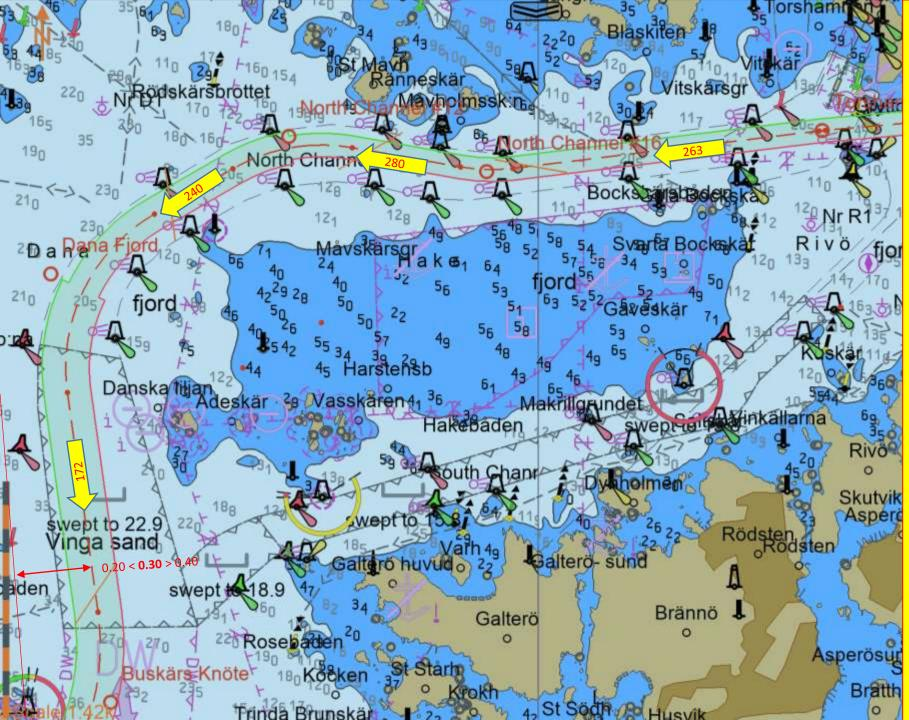
Current may be significant after Brandnäs out to Vinga Sand.

Outbound vessels from North Channel = Right of way. Check traffic from fairway N. Vinga.

WOL: Trubaduren over Böttö Västra (green buoy) in bearing 215 / (Trinda Brunskär = centre of turn R=0,9´)

Check traffic situation for a good plan out of traffic area. Option: Inform VTS Göteborg

If westbound after Ekeskärsbåden: Note shallow water (10m), keep 1M off Vinga land.



#### **OUTBOUND via North Channel**

Courses: 258 – 265 – 263 - 280 – 240 – 172 – 214

No meetings of big vessels in the turns – adjust speed.

Draft less than 10m, possibility to navigate outside fairway in emergency.

Cable between Bocken and Dynan.

Rivö: Slow speed (10 knots) if bunker operations Rivö and/or sensitive operations at Torshamnen.

Current may be significant between Torshamnen and Måvholmsbådan.

WOL: Passing Skäddan

WOL: St Måvholmen (EBL 238 over No13)

Anchor position at Dana (Rossbåden 270/0,35')

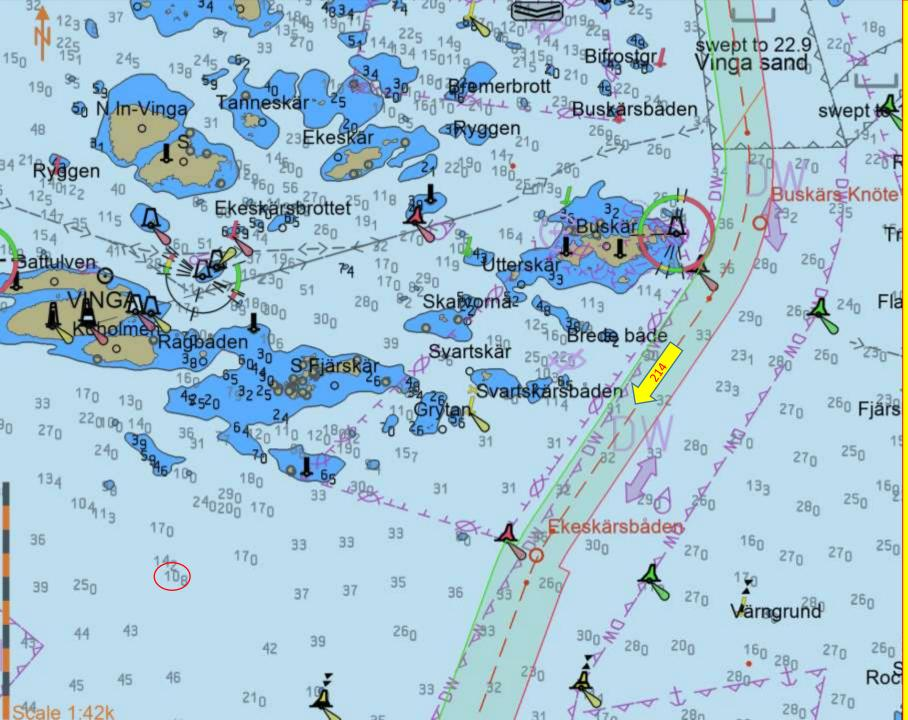
WOL: Måvholmsbådan (No8 over No9) / (EBL 175 over Danska Liljan)

Check traffic from fairway N. Vinga.

WOL: Knöten (EBL 215 over Knöten lighthouse)

Check traffic situation for a good plan out of traffic area. Option: Inform VTS Göteborg.

If westbound after Ekeskärsbåden: Note shallow water (10m), keep 1M off Vinga land.



#### **OUTBOUND via North Channel**

Courses: 258 – 265 – 263 - 280 – 240 – 172 – 214

No meetings of big vessels in the turns - adjust speed.

Draft less than 10m, possibility to navigate outside fairway in emergency.

Cable between Bocken and Dynan.

Rivö: Slow speed (10 knots) if bunker operations Rivö and/or sensitive operations at Torshamnen.

Current may be significant between Torshamnen and **Fla** Måvholmsbådan.

WOL: Passing Skäddan

WOL: St Måvholmen (EBL 238 over No13)

Anchor position at Dana (Rossbåden 270/0,35')

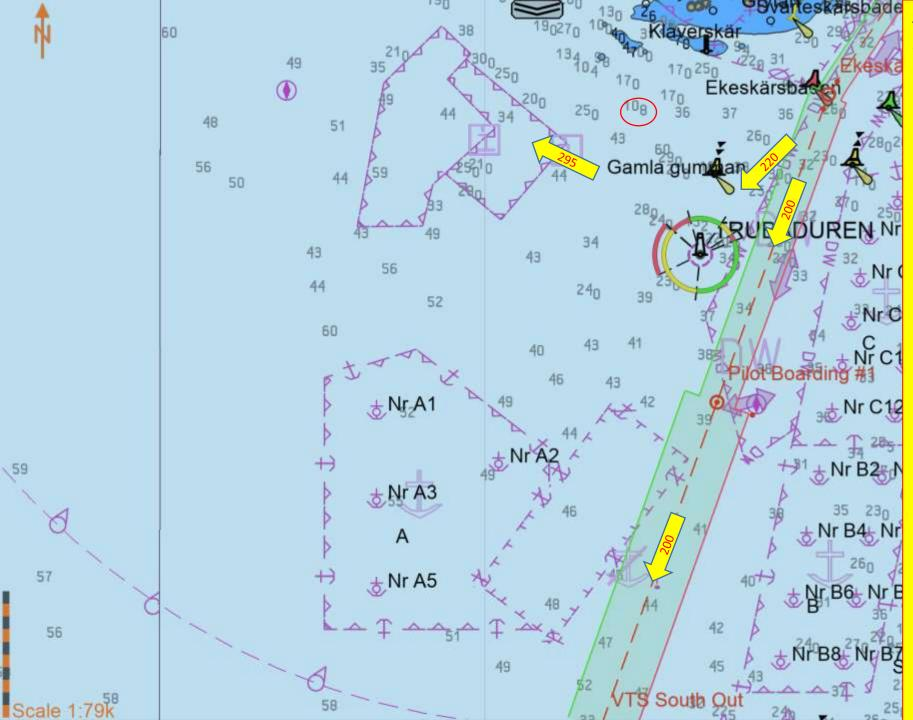
WOL: Måvholmsbådan (No8 over No9) / (EBL 175 over Danska Liljan)

Check traffic from fairway N. Vinga.

WOL: Knöten (EBL 215 over Knöten lighthouse)

Check traffic situation for a good plan out of traffic area. Option: Inform VTS Göteborg.

If westbound after Ekeskärsbåden: Note shallow water (10m), keep 1M off Vinga land.



### OUTBOUND leaving the area

# Watch VHF Ch 13

Observe traffic to/from anchorage areas and the port

Make ship-to-ship agreement (VHF Ch 13)

Keep clear of shallow water SW of Klåveskär and Vinga